


310420 E 824173 N 724.11 m AOD 175° 29.0 km

Horizontal field of view:90° (cylindrical projection)Principal distance522 mmPaper size:841 x 297 mm (half A1)Correct printed image size:820 x 130 mm

Camera: Lens: Camera height: Date and time:

Canon EOS 6D Mark II EF50mm f/1.4 USM 1.5 m AGL 11/08/2024, 08:53:26



310420 E 824173 N 724.11 m AOD 265° 29.0 km

Horizontal field of view: Principal distance Paper size: Correct printed image size: 820 x 130 mm


90° (cylindrical projection) 522 mm 841 x 297 mm (half A1)

Camera: Lens: Camera height: Date and time:

Canon EOS 6D Mark II EF50mm f/1.4 USM 1.5 m AGL 11/08/2024, 08:53:26

Extent of 53.5° planar panorama — Extent of construct panorama —			
Corriegarth (52.7km)	Proposed Development (29km) Dunmaglass Estate (45.1km)	Farr (35.9km)	
C <u>orriegarth 2 (52km</u> )	Abe <u>rarder (44.7</u> km)	Glen <u>Kyllachy (34.</u> 8km)	
Highland (34.3km)			

Figure: 5.40.c Viewpoint 24: Creagan a Chaise



Eye level: Direction of view: Nearest turbine:

310420 E 824173 N 724.11 m AOD 355° 29.0 km

Horizontal field of view:90° (cylindrical projection)Principal distance522 mmPaper size:841 x 297 mm (half A1)Correct printed image size:820 x 130 mm

Lens: Camera height: Date and time:

Canon EOS 6D Mark II EF50mm f/1.4 USM 1.5 m AGL 11/08/2024, 08:53:26

<u>schyle (24.</u> 2km)	Berry Burn (18.1km)
(15.4km)	Berry Burn II (19.7km)

Figure: 5.40.d Viewpoint 24: Creagan a Chaise



310420 E 824173 N 724.11 m AOD 85° 29.0 km

Horizontal field of view: Principal distance Principal distance522 mmPaper size:841 x 297 mm (half A1)Correct printed image size:820 x 130 mm


90° (cylindrical projection)

Camera: Lens: Camera height: Date and time:

Canon EOS 6D Mark II EF50mm f/1.4 USM 1.5 m AGL 11/08/2024, 08:53:26

Reproduced from Ordnance Survey digital data © Crown copyright and database rights 2025. All rights reserved. Licence number AC0000808122.

Figure: 5.40.e Viewpoint 24: Creagan a Chaise



724.11 m AOD 265° 29.0 km

Horizontal field of view: Principal distance Paper size: Correct printed image size: 820 x 260 mm

53.5° (planar projection) 812.5 mm 841 x 297 mm (half A1)

Lens: Camera height: Date and time:

Canon EOS 6D Mark II EF50mm f/1.4 USM 1.5 m AGL 11/08/2024, 08:53:26



310420 E 824173 N 724.11 m AOD 265° 29.0 km

Horizontal field of view:53.5° (planar projection)Principal distance812.5 mmPaper size:841 x 297 mm (half A1)Correct printed image size:820 x 260 mm

Camera: Lens: Camera height: Date and time:

Canon EOS 6D Mark II EF50mm f/1.4 USM 1.5 m AGL 11/08/2024, 08:53:26

Reproduced from Ordnance Survey digital data © Crown copyright and database rights 2025. All rights reserved. Licence number AC0000808122.

Figure: 5.40.g Viewpoint 24: Creagan a Chaise



310420 E 824173 N 724.11 m AOD 265° 29.0 km

Horizontal field of view:53.5° (planar projection)Principal distance812.5 mmPaper size:841 x 297 mm (half A1)Correct printed image size:820 x 260 mm

Camera: Lens: Camera height: Date and time:

Canon EOS 6D Mark II EF50mm f/1.4 USM 1.5 m AGL 11/08/2024, 08:53:26

Reproduced from Ordnance Survey digital data © Crown copyright and database rights 2025. All rights reserved. Licence number AC0000808122.

Figure: 5.40.h Viewpoint 24: Creagan a Chaise